


Egrets Way Phase 5

Riverside Park, Newhaven (south) to The Street, Piddinghoe (north)

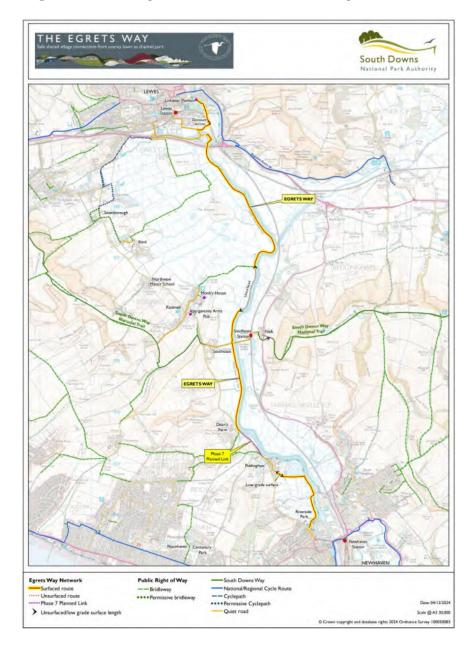
New 1.5km shared-use path

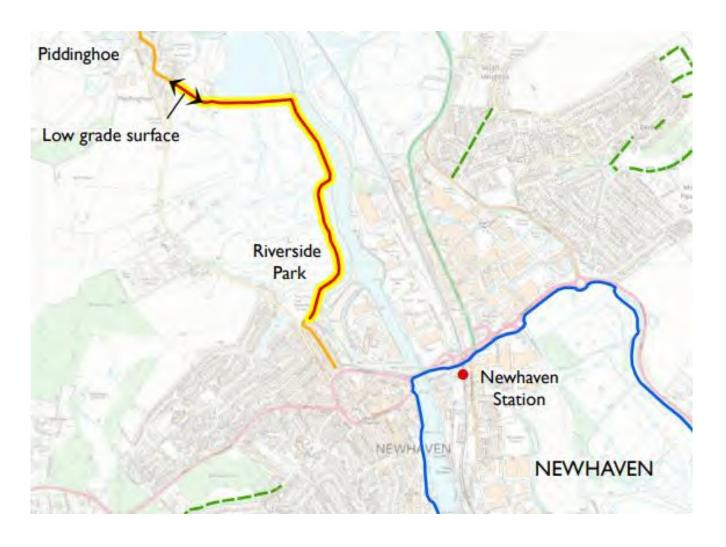
Before v After Photos



Egrets Way Overview Map and Phase 5 (Newhaven to Piddinghoe)











Riverside Park junction with Robinson Road, Newhaven (approx Chainage 2070) looking north.

The southern extent of Egrets Way Ph5.




Previous 3-2.5m wide, degraded / uneven, broken, sealed surface, access restricting barrier and non-compliant grate



Opened February 2022

Re-profiled and widened entrance, demountable bollards and small-wheel friendly grate. New 3m wide, sealed surface with concrete edging and improved path connections





Riverside Park (approx Chainage 1640) looking south (top) and north (below)



Previous old, degraded / uneven and broken sealed surface 2.5m wide



Opened February 2022 Re-profiled, widened to 3m, sealed surface and concrete edging.















Re-profiled, widened to 2.5m width, new unbound gravel, limestone dust capped surface

Opened November 2021


Riverside Park (approx Chainage 1550) looking north
Previous degraded gravel surface 1.5m width, narrowing to <0.8m







End of Riverside Park (approx Chainage 1450) looking north (top left) and south (bottom right) at end of previous degraded gravel surface <0.8m width and riverside section (no path)



Opened November 2021

Riverside Park

- Re-profiled, widened to 2.5m width, new unbound gravel, limestone dust capped surface.

Opened January 2023

Riverside section alongside River Ouse - New path constructed 2.5m width, unbound

2.5m width, unbound gravel, limestone dust capped surface

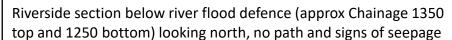






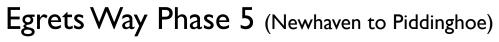
Opened
January 2023
Riverside
section New path
constructed
2.5m width,
unbound
gravel,
limestone dust
capped
surface















Riverside section below river flood defence and turning onto NSSC access track (approx Chainage 940) looking north (top) looking south (bottom)



Opened January 2023

South Downs
National Park Authority

Riverside
section New path
constructed
2.5m width,
unbound
gravel,
limestone dust
capped
surface







Newhaven and Seaford Sailing Club (NSSC) access track (approx Chainage 940) looking west



Opened January 2023

NSSC access track - New path constructed 3m width, unbound gravel, limestone dust capped surface

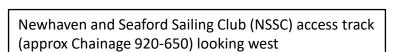






Opened January 2023 NSSC access track -New path constructed 3m width, unbound gravel, limestone dust capped surface











Newhaven and Seaford Sailing Club (NSSC) access track junction with The Street, Piddinghoe (approx Chainage 350) looking west (top) and east (bottom).

The northern extent of Egrets Way Ph5.





Opened January 2023

NSSC access track improvements

 Additional drainage grips surface reprofiling, regrading and gravel infill